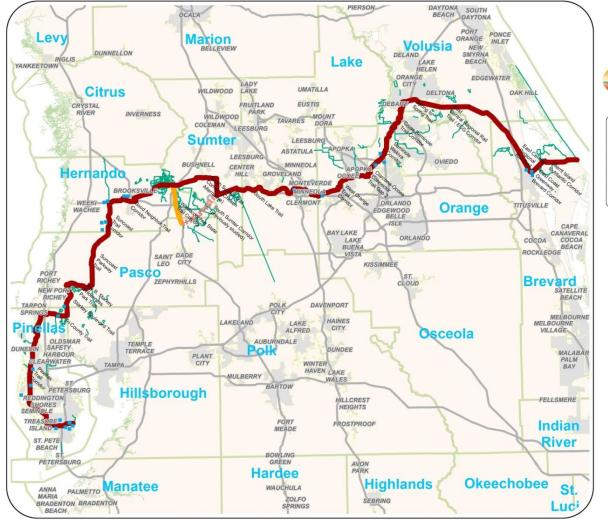


Urban-Rural Overlay

C2CTRAIL.COM



Legend BRANCH C2C Trail Study Area Other Trails

- 250 Miles
- 75% complete
- 60 miles of gaps
- 20 Trails
- 9 counties

C2CTRAIL.COM


Urban – Rural Overlay Study

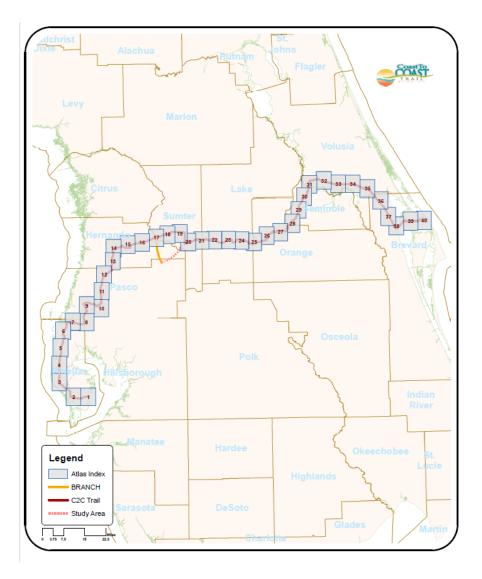
- Assets and Opportunities Inventory
 - Atlas
- Branding
 - Maintain local character
 - Create common overlay
 - E.g.: Good Neighbor Trail a part of the Coast to Coast Trail
- Design Guidance

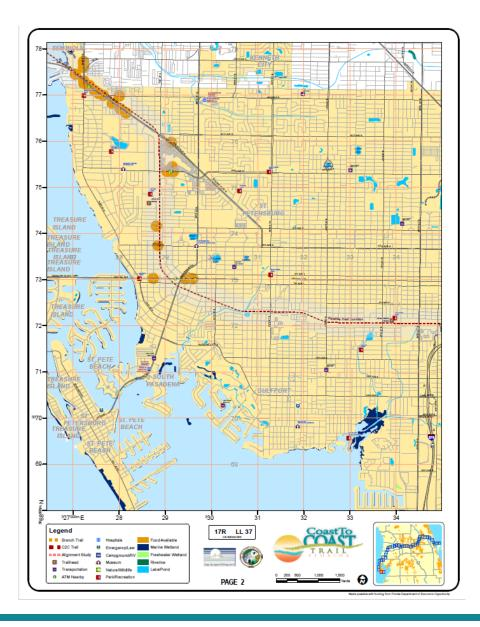
C2CTRAIL.COM

Atlas

C2CTRAIL.COM








Branding

C2CTRAIL.COM





C:6 M:81 Y:100 K:1	C:0 M:6 Y:23 K:0
C:11 M:22 Y:100 K:0	C:5 M:15 Y:72 K:0
C:62 M:38 Y:100 K:20	C:38 M:20 Y:100 K:1
C:83 M:33 Y:40 K:5	C:63 M:6 Y:23 K:0






coast to coast wayfinding concept

alta


C2CTRAIL.COM

























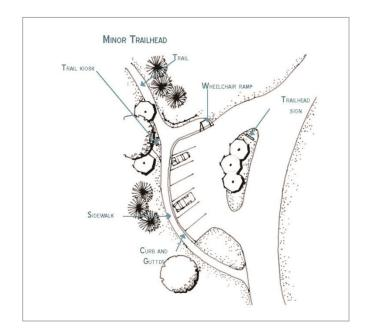
Design Guidance

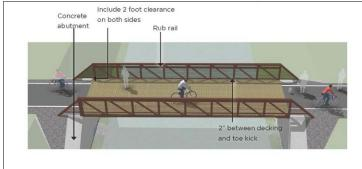
C2CTRAIL.COM

Design Guidance

- Fencing
- Landscaping
- Roadway Intersections
- Pedestrian Crossings
- Trailheads
- Amenities







C2CTRAIL.COM







Download the Report and Atlas

C2Ctrail.com



C2CTRAIL.COM